

## LINE LEGEND

- Meredith Property Line Proposed Excavation Limit Elburn Property Line - Current Excavation Limit
- Undisturbed Greenspace Area will remain undisturbed by earth moving activities (i.e. excavation, stockpiles, berms,

etc). Designated use will be cropland or grassed wildlife area.

Screening Berm - To be built using overburden & interburden mat'l excavated in Phase 1, and built to a minimum 25ft height. All exterior slopes will be covered with at least 1ft of topsoil, graded to 3H:1V or shallower, & seeded with native grasses. Interior slopes will be graded to 2.5H:1V.

Mined Out / Active Mining **Zone** - To be excavated underwater at mine operator's discretion.

Overburden Storage Zone -Mined-out areas used for storing overburden & interburden mat'l. All exterior slopes will be graded to 3H:1V or shallower & seeded with native grasses when completed.

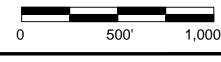
Mining or Overburden Storage Zone - To be excavated at mine operator's discretion. Areas that prove unsuitable for mining may be used for storing overburden & interburden mat'l.

**Reclamation Zone** - To be reclaimed in phases during mining. All exterior slopes will be graded to 3H:1V or shallower & seeded with native grasses.

No excavation will take place outside of setback lines. Diagram is conceptual, actual zone areas may vary from what is shown.

Final surface area of water bodies may vary depending on the extent of mining & the final groundwater elevation.

Future, significant alterations to this reclamation plan will be made by mutual consent of the mine operator and Kane County.



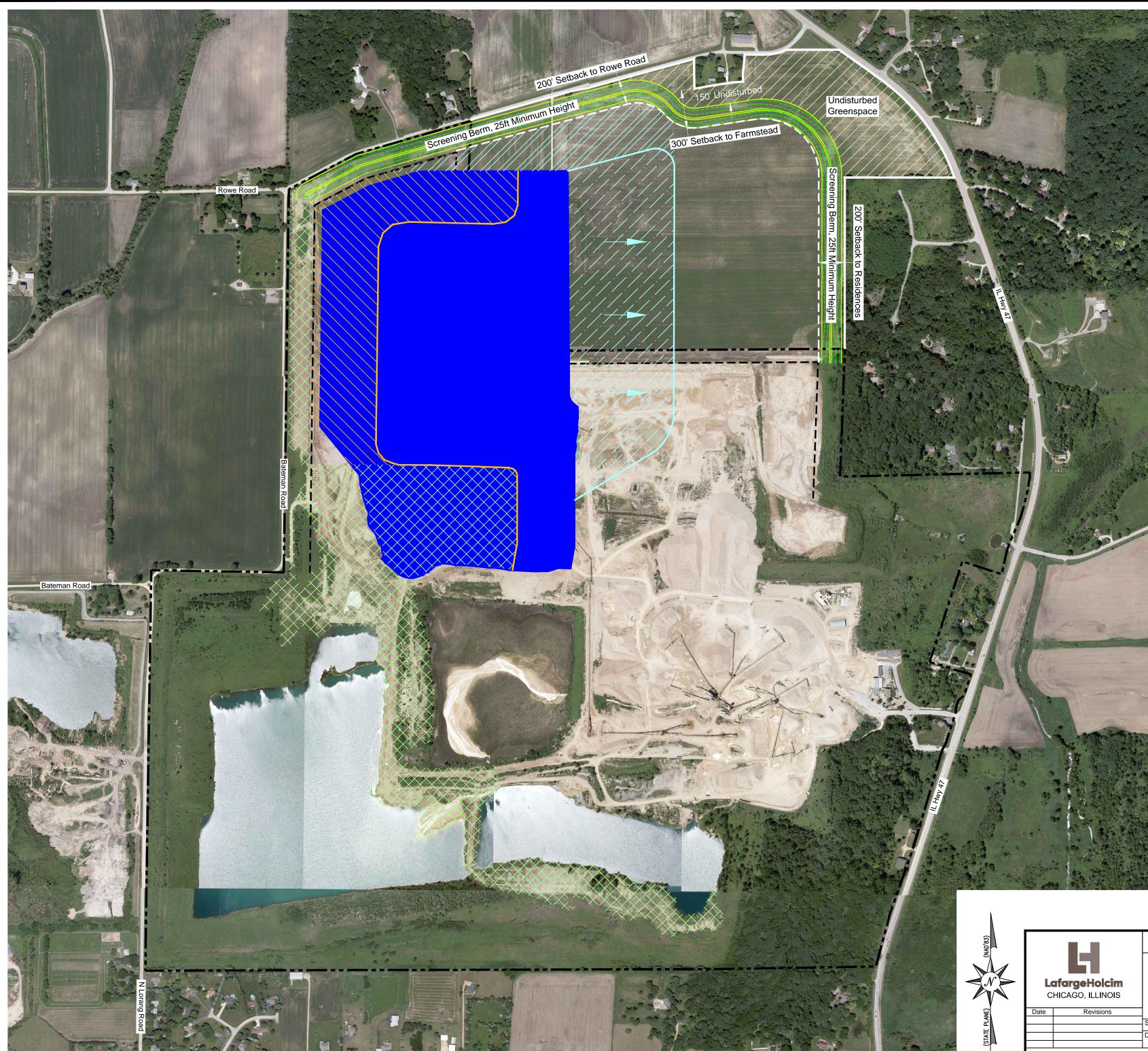
Mid-America Region

Proposed Land Use & Reclamation Mining Phase 1

FOR ELBURN SAND & GRAVEL

						K A	ANE COUNTY, IL		
Scale: 1" =	5001	loh No:					Date: 07/25/2019		
						Duic	· 07/25/2019		
Drawn By:	Desig	gn By:	Reviewed	By:			Sheet:		
PDC	P	DC	MT, JF	-			1 of 4		
							1014		

///



## LINE LEGEND

- Meredith Property Line Proposed Excavation Limit Elburn Property Line -- Current Excavation Limit \_\_\_\_
- Undisturbed Greenspace Area will remain undisturbed by earth moving activities (i.e. excavation, stockpiles, berms,

etc). Designated use will be cropland or grassed wildlife area.

Screening Berm - To be built using overburden & interburden mat'l excavated in Phase 1, and built to a minimum 25ft height. All exterior slopes will be covered with at least 1ft of topsoil, graded to 3H:1V or shallower, & seeded with native grasses. Interior slopes will be graded to 2.5H:1V.

Mined Out / Active Mining **Zone** - To be excavated underwater at mine operator's discretion.

Overburden Storage Zone -Mined-out areas used for storing overburden & interburden mat'l. All exterior slopes will be graded to 3H:1V or shallower & seeded with native grasses when completed.

Mining or Overburden Storage Zone - To be excavated at mine operator's discretion. Areas that prove unsuitable for mining may be used for storing overburden & interburden mat'l.


///

**Reclamation Zone** - To be reclaimed in phases during mining. All slopes will be seeded with native grasses.

No excavation will take place outside of setback lines. Diagram is conceptual, actual zone areas may vary from what is shown.

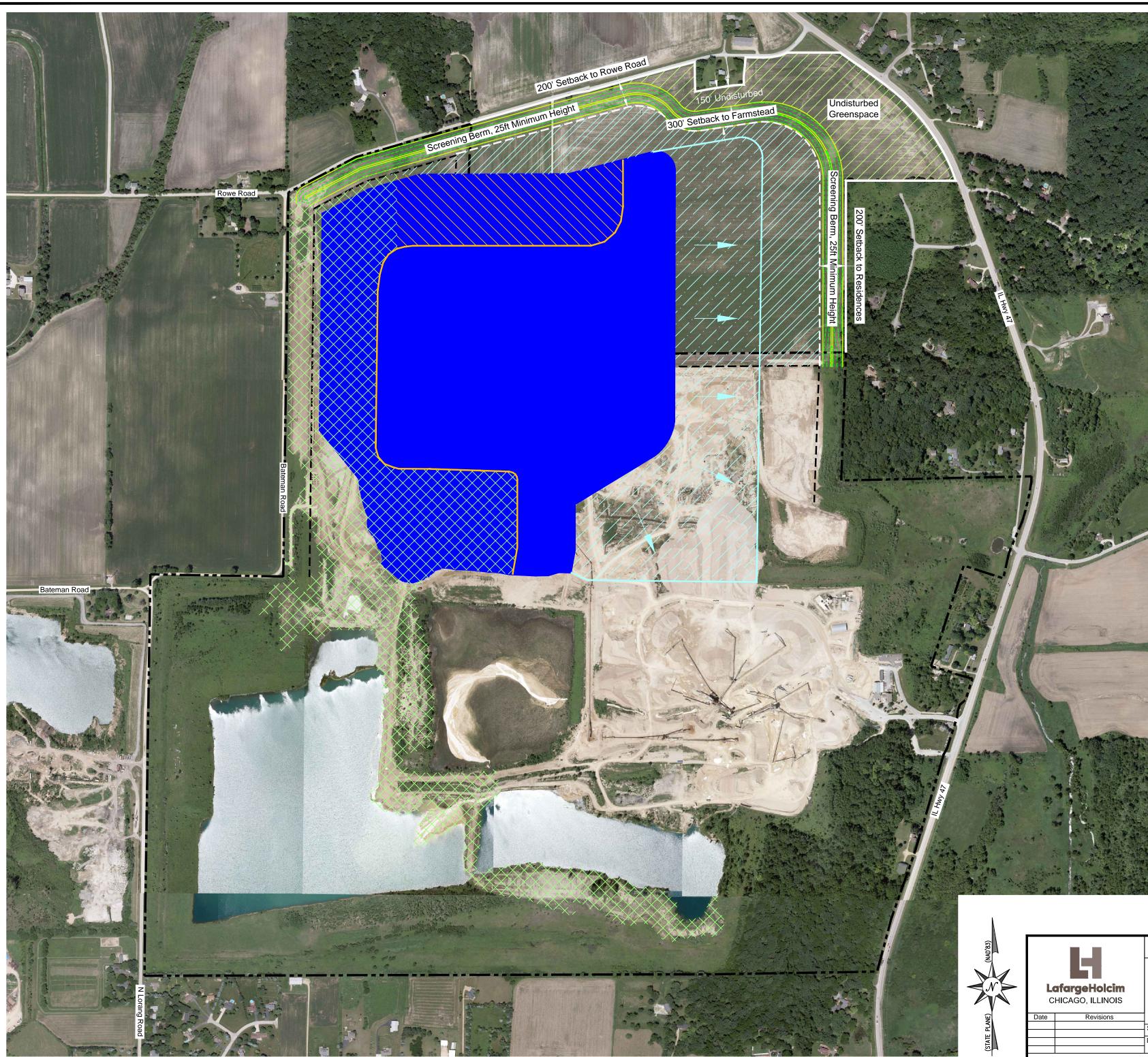
Final surface area of water bodies may vary depending on the extent of mining & the final groundwater elevation.

Future, significant alterations to this reclamation plan will be made by mutual consent of the mine operator and Kane County.



FOR ELBURN SAND & GRAVEL

							K/	ANE COUNTY, IL
	Scale: 1" = 500'		Job No:				Date	07/25/2019
							- 0.00	07/25/2019
	Drawn By:	Desi	gn By:	Reviewed	By:			Sheet:
	PDC	PDC		MT, JF				2 of 4
								2014



## LINE LEGEND

- Meredith Property Line Proposed Excavation Limit Elburn Property Line -- Current Excavation Limit \_\_\_\_
- Undisturbed Greenspace Area will remain undisturbed by earth moving activities (i.e. excavation, stockpiles, berms,

etc). Designated use will be cropland or grassed wildlife area.

Screening Berm - To be built using overburden & interburden mat'l excavated in Phase 1, and built to a minimum 25ft height. All exterior slopes will be covered with at least 1ft of topsoil, graded to 3H:1V or shallower, & seeded with native grasses. Interior slopes will be graded to 2.5H:1V.

Mined Out / Active Mining **Zone** - To be excavated underwater at mine operator's discretion.

Overburden Storage Zone -Mined-out areas used for storing overburden & interburden mat'l. All exterior slopes will be graded to 3H:1V or shallower & seeded with native grasses when completed.

Mining or Overburden Storage Zone - To be excavated at mine operator's discretion. Areas that prove unsuitable for mining may be used for storing overburden & interburden mat'l.

**Reclamation Zone** - To be reclaimed in phases during mining. All slopes will be seeded with native grasses.

No excavation will take place outside of setback lines. Diagram is conceptual, actual zone areas may vary from what is shown.

Final surface area of water bodies may vary depending on the extent of mining & the final groundwater elevation.

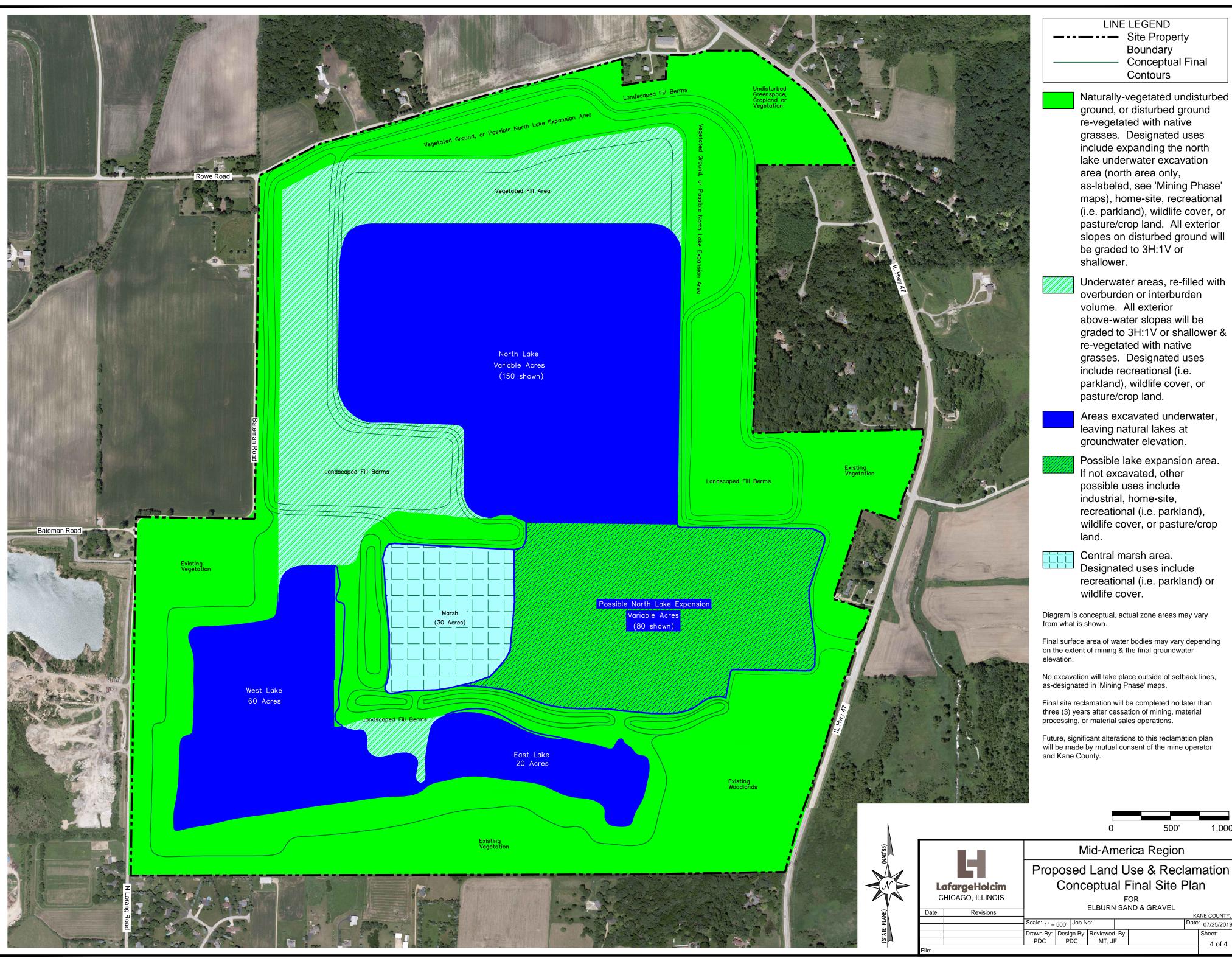
Future, significant alterations to this reclamation plan will be made by mutual consent of the mine operator and Kane County.



Proposed Land Use & Reclamation Mining Phase 3

FOR ELBURN SAND & GRAVEL

-								K/	ANE COUNTY, IL
		Scale: 1" = 500'		Job No:				Date	07/25/2019
								07/25/2019	
		Drawn By:	Desi	gn By:	Reviewed	By:			Sheet:
		PDC	Р	DC	MT, JI	-			3 of 4
									0014



LINE LEGEND					
	Site Property				
	Boundary				
	Conceptual Final				
	Contours				

Naturally-vegetated undisturbed ground, or disturbed ground re-vegetated with native grasses. Designated uses include expanding the north lake underwater excavation area (north area only, as-labeled, see 'Mining Phase' maps), home-site, recreational (i.e. parkland), wildlife cover, or pasture/crop land. All exterior slopes on disturbed ground will be graded to 3H:1V or shallower.

Underwater areas, re-filled with overburden or interburden volume. All exterior above-water slopes will be graded to 3H:1V or shallower & re-vegetated with native grasses. Designated uses include recreational (i.e. parkland), wildlife cover, or pasture/crop land.

Areas excavated underwater, leaving natural lakes at groundwater elevation.

Possible lake expansion area. If not excavated, other possible uses include industrial, home-site, recreational (i.e. parkland), wildlife cover, or pasture/crop land.

Central marsh area. Designated uses include recreational (i.e. parkland) or wildlife cover.

Diagram is conceptual, actual zone areas may vary from what is shown.

Final surface area of water bodies may vary depending on the extent of mining & the final groundwater

No excavation will take place outside of setback lines, as-designated in 'Mining Phase' maps.

Final site reclamation will be completed no later than three (3) years after cessation of mining, material processing, or material sales operations.

Future, significant alterations to this reclamation plan will be made by mutual consent of the mine operator and Kane County.



KANE COUNTY,

Date: 07/25/2019

Sheet: 4 of 4

Mid-America Region

Conceptual Final Site Plan FOR ELBURN SAND & GRAVEL